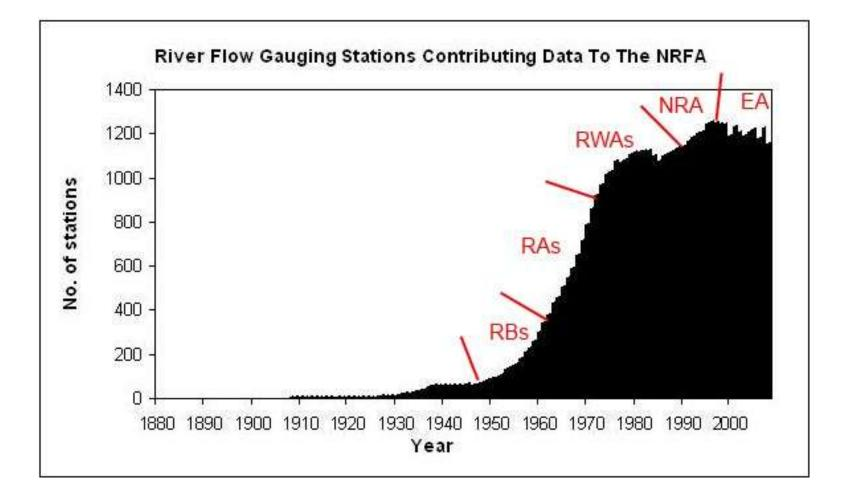
Mike Lowing (XIH)

- 1948 River Boards Act (1951 in Scotland)
- 1963 Water Resources Act River Authorities in E&W
- 1973 Water Act RWAs in E&W
- 1989 Water Act NRA
- 1995 Environment Act EA (E&W), SEPA
- 2013 EA (E), NRW (W)



- 1945 Water Act MHLG SWS
- 1963 Water Resources Act WRB
- 1965 IH formed from HRU (DSIR)
- 1969 IH awarded FSR work
- 1973 Water Act WDU spun off from WRB
- 1982 WDU Split up archives to IH/BGS
- 2000 (April 1st) IH absorbed into CEH

Hydrological data UK





INSTITUTE OF HYDROLOGY . BRITISH GEOLOGICAL SURVEY

INLAND WATER SURVEYING IN THE UNITED KINGDOM -

A SHORT HISTORY

M. L. LEES

Institute of Hydrology

A seminar was held at the Institute of Hydrology in October 1985 to celebrate the fiftieth anniversary of the formation of the Inland Water Survey. At the seminar Dr R. W. Herschy presented a paper reviewing the events which led up to the establishment of the INLAND WATER SURVEY and examined the development of hydrometric monitoring over the following thirty years. This article draws directly on material provided by Dr Herschy to document the evolution of the hydrometric networks in the United Kingdom. The impact of the 1963 Water Act, and subsequent legislation, is then considered with particular reference to the growth and contraction, of the gauging station network and contemporary developments in data acquisition and archiving practices.


http://www.ceh.ac.uk/data/nrfa/nhmp/annu al_review/feature_articles

The deadly floods of 1968



Above –July Right – Tonbridge in September








- The 380Z
- Honeywell mainframe






DROLOGY . BRITISH GEOLOGICAL SURVE

• The first Yearbook




• The early years




The 1988-92 Drought

INSTITUTE OF HYDROLOGY . BRITISH GEOLOGICAL SURVEY

- Another drought
- 4 to 3 now



- The Register
- A Sigma terminal



• Will this appear again in hardcopy?